


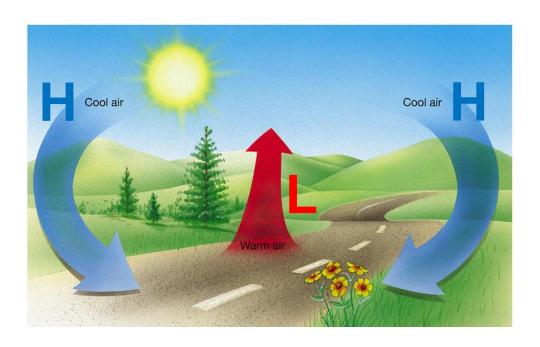
PART 2 Wind



Local and Global Winds

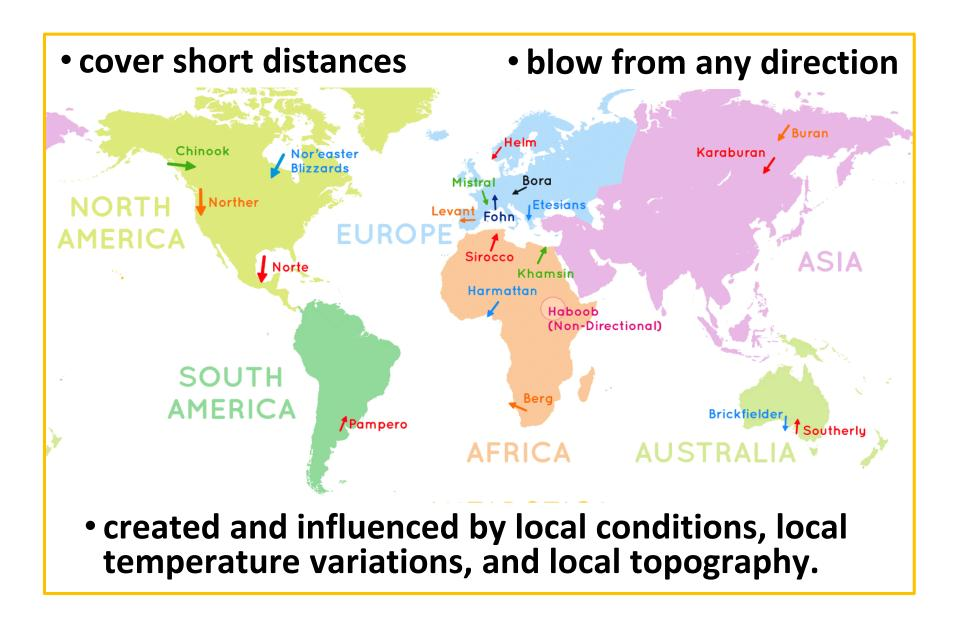
Wind is the horizontal movement of air.

All wind is caused by air pressure differences due to the uneven heating of Earth's surface, which sets convection currents in motion: warm air rises and cool air falls.



- Convection currents on a small scale (over short distances) cause local winds - felt on the ground, often seasonal.
- Convection currents on a large scale (resulting from the difference in absorption of solar energy between the equatorial and polar zones on Earth) cause global winds.

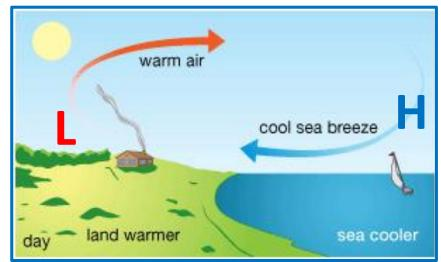
Local Winds

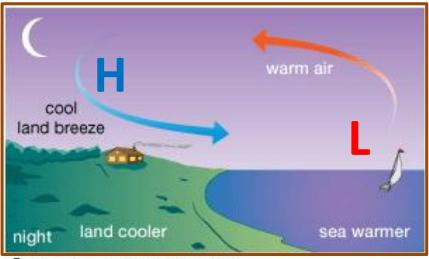


Types of Local Winds

Sea and **land** breezes are formed by varying temperature differences between the land and water.

- During the day the land heats up faster than the water:
 - the air above the land warms up and rises, forming a low pressure area;
 - > the wind will blow from the sea to the land, called a sea breeze.
- At night, land cools off faster than the sea:
 - the air above the sea surface warms up and rises;
 - > and the wind will now blow from the land to the sea, called a land breeze.



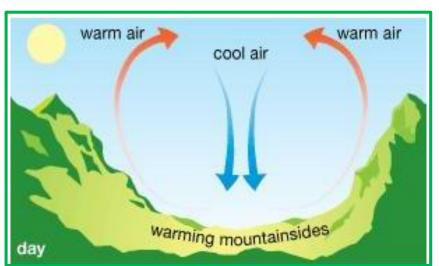


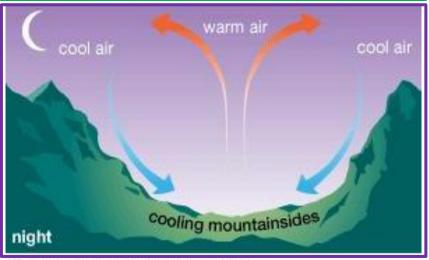
© 2010 Encyclopædia Britannica, Inc.

Types of Local Winds

Mountain and valley breezes are examples of local winds caused by the topography of an area.

- During the day the mountain slopes heat up:
 - the warm less dense air flows up the mountain;
 - this is called a valley breeze.
- At night, the mountain will cool off faster than the valley:
 - the cool mountain air descends;
 - this is called a mountain breeze.





© 2008 Encyclopædia Britannica, Inc.

Global Winds Formation

Pressure Belts 0° Equato

A series of pressure/wind belts circles the Earth; between them there are calm areas where air is rising or falling.

• Example:

- > since the warm air near the equator is less dense, it rises forming areas of low pressure
- the cold air near the poles sinks because it is more dense, forming areas of high pressure

The air moves in large <u>circular patterns</u> called <u>convection cells</u>.

Types of Global Winds

Polar high

olar easterlies

trade winds

trade winds

Subpolar

Doldrums:

 Calm and weak surface winds located at the equator.

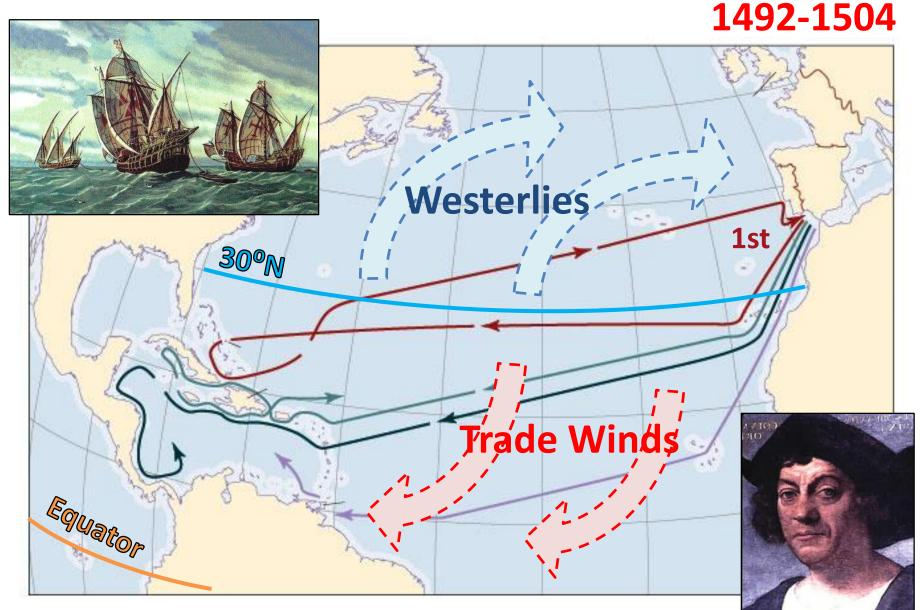
 Name origin: early sailors found that there were no winds near the equator for considerable periods of time (these calm periods were called doldrums) - the ships were essentially stuck in one place, not being able to move forward.

Trade Winds:

 Found between about 30° (north and south) latitude and the equator.

- Steady and strong, blow about 11 to 13 mph.
- Name origin: from their ability to propel trading ships across the ocean.

Voyages of Christopher Columbus



Types of Global Winds

Horse latitudes: calm areas at 30°

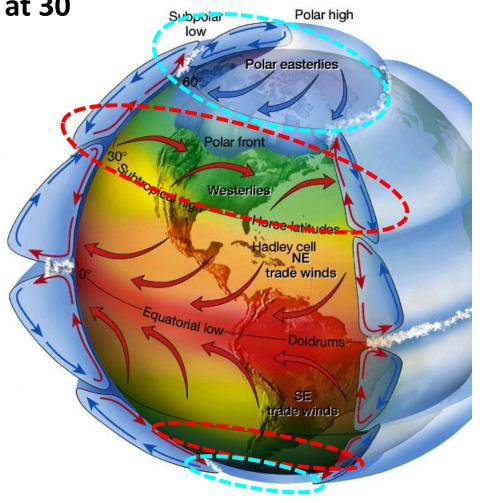
Prevailing Westerlies:

 Strong winds located in the belt from 30-60°latitude in both hemispheres.

- Originate in horse latitudes.
- Blow from west, tend towards the poles.

Polar Easterlies:

- Cold, dry, weak, irregular.
- Found near the North and South Poles reaching to 60° latitude.



Both of these have a strong impact on the US weather.