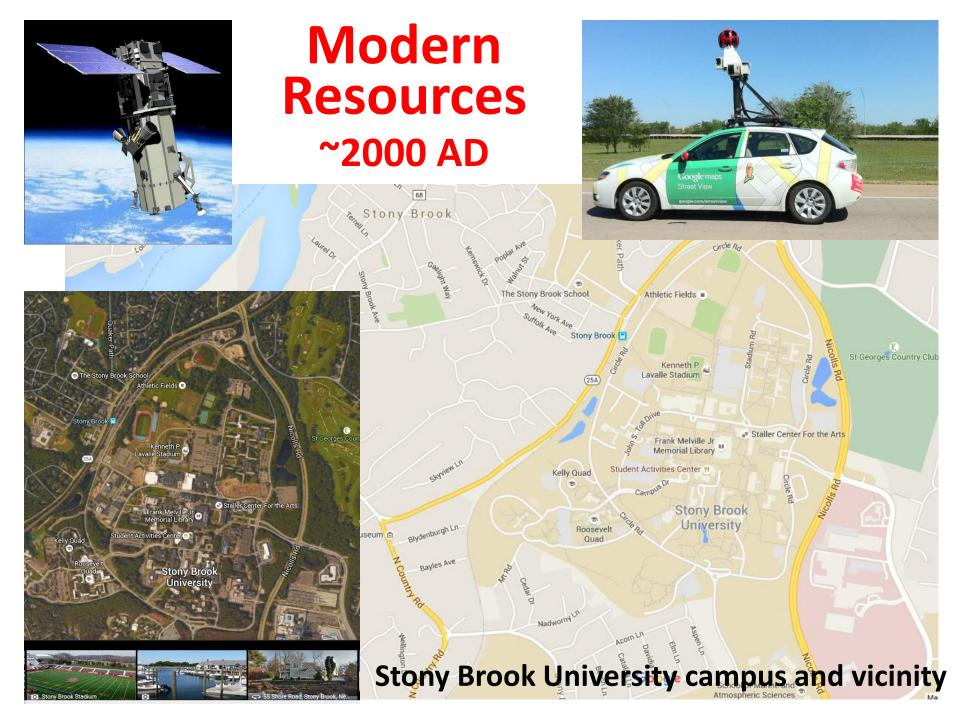
# History of Cartography, the art and science of making maps

Oldest known maps are Babylonian clay tablets.





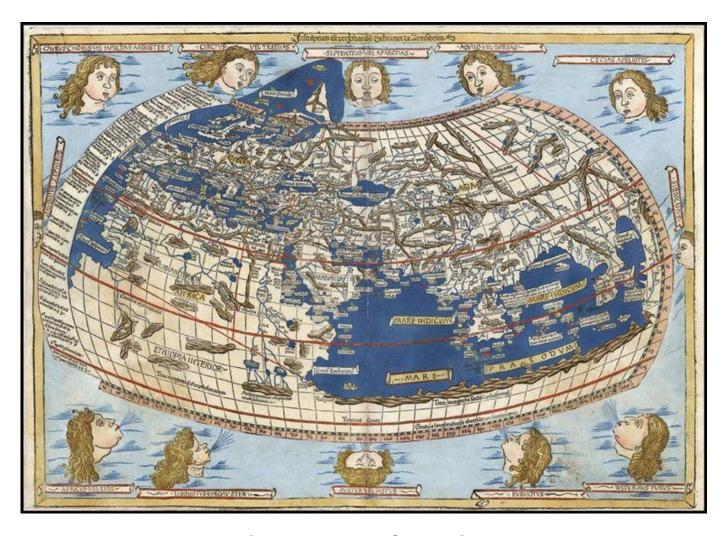
Inscriptions depict small areas like a village or a city.



## **History: Greek and Roman Maps**

Ptolemy's

(AD 85-165)
"world map"
shows
the Old World
from about
60°N
to 30°S
latitudes.



Note the *pretty accurate* depiction of Mediterranean, Arabian Peninsula and North Africa regions.

### **History: Medieval Maps**

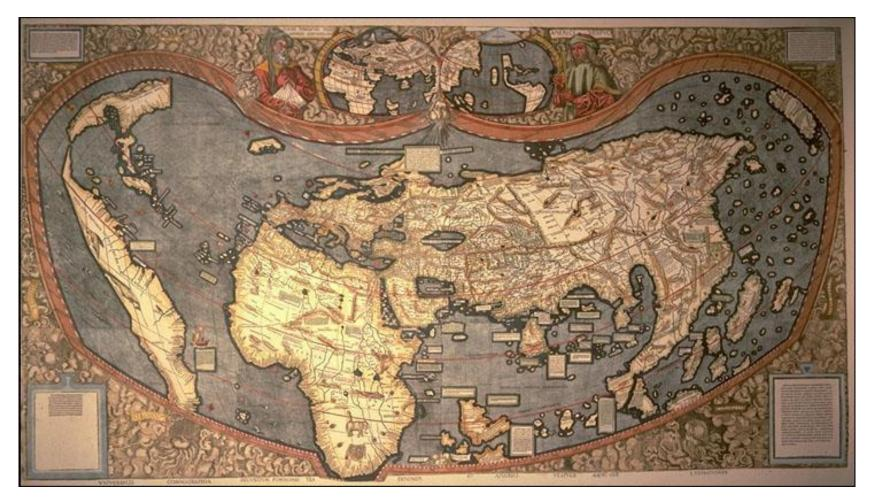
• Before 15<sup>th</sup> century, maps were <u>hand drawn</u> which made their distribution extremely limited.



• "T-O maps" appeared in religious books and were dominated by religious views, most maps centered at *Jerusalem*.

#### **History: Renaissance Maps**


Beginning in the 15<sup>th</sup> century, the <u>invention of printing</u> made maps much more widely available.



First map to use the name "America" to label the New World, ~1507

#### The Fool's Cap World Map

Are maps realistic representations of the actual world?



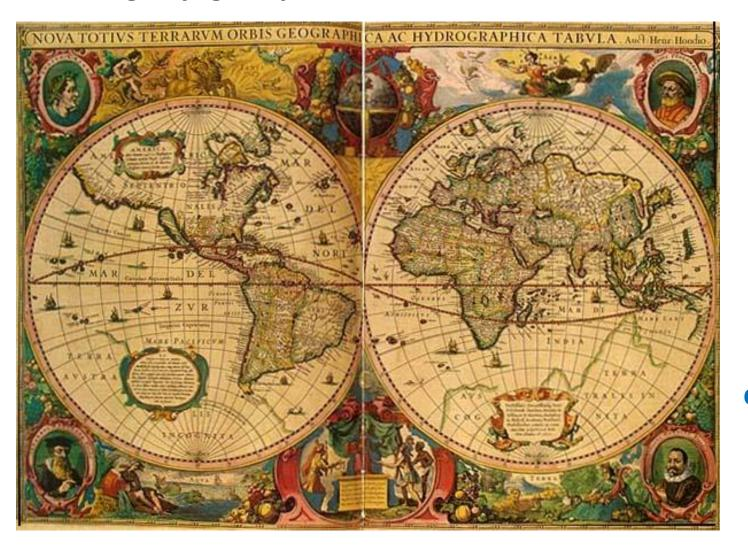
Not really!

A map can display only a few selected features, usually in highly symbolic styles.

All maps are estimations, generalizations, and interpretations of true geographic conditions, made according to certain basic assumptions which are not always true or verifiable.

### **History: World Maps**

First whole-world maps began to appear in the early 16<sup>th</sup> century following voyages by Columbus and others to the *New World*.



Terrarum Orbis

by Henricus Hondius, 1633

Which
two
continents
are
still
missing?